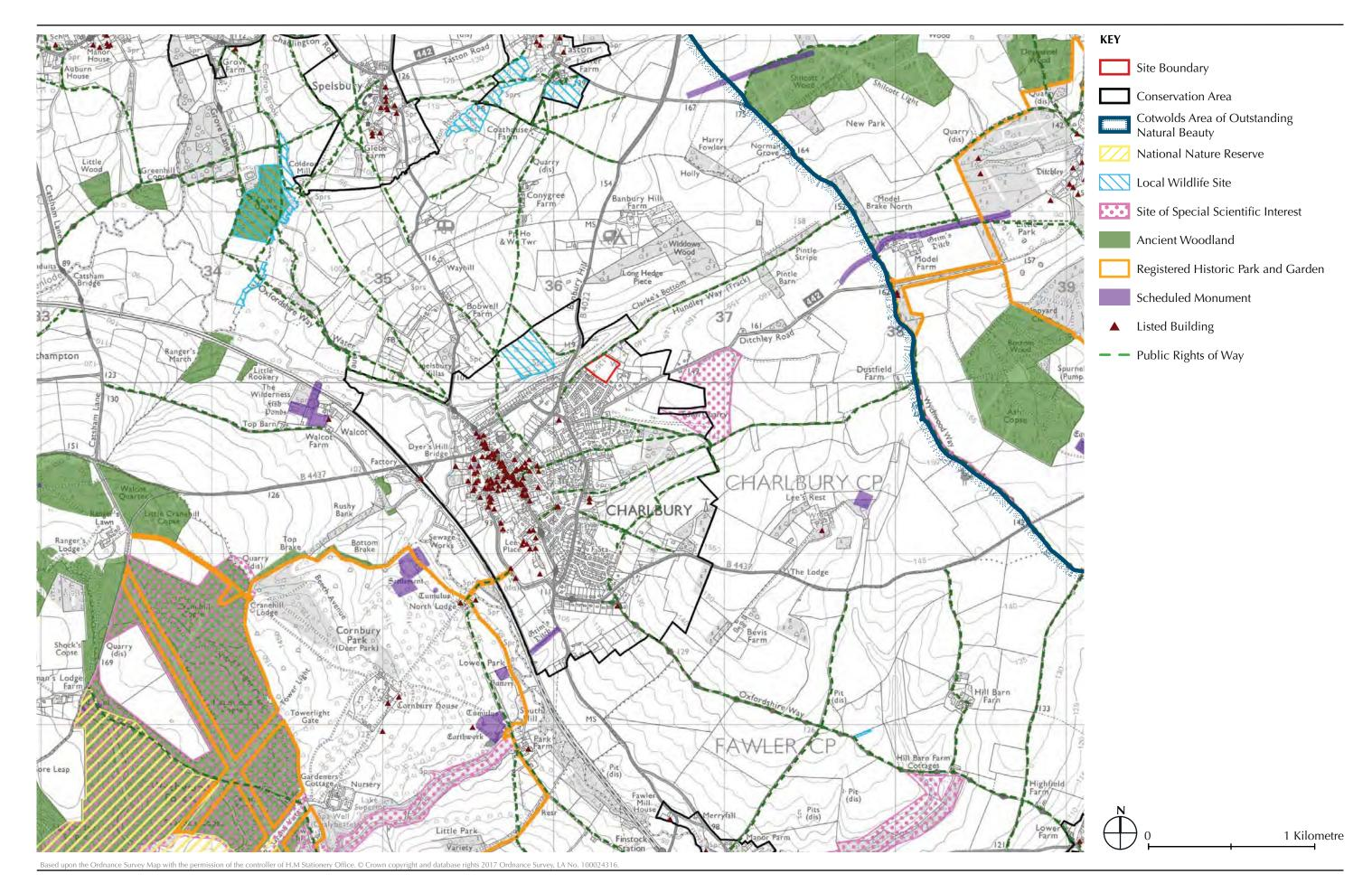
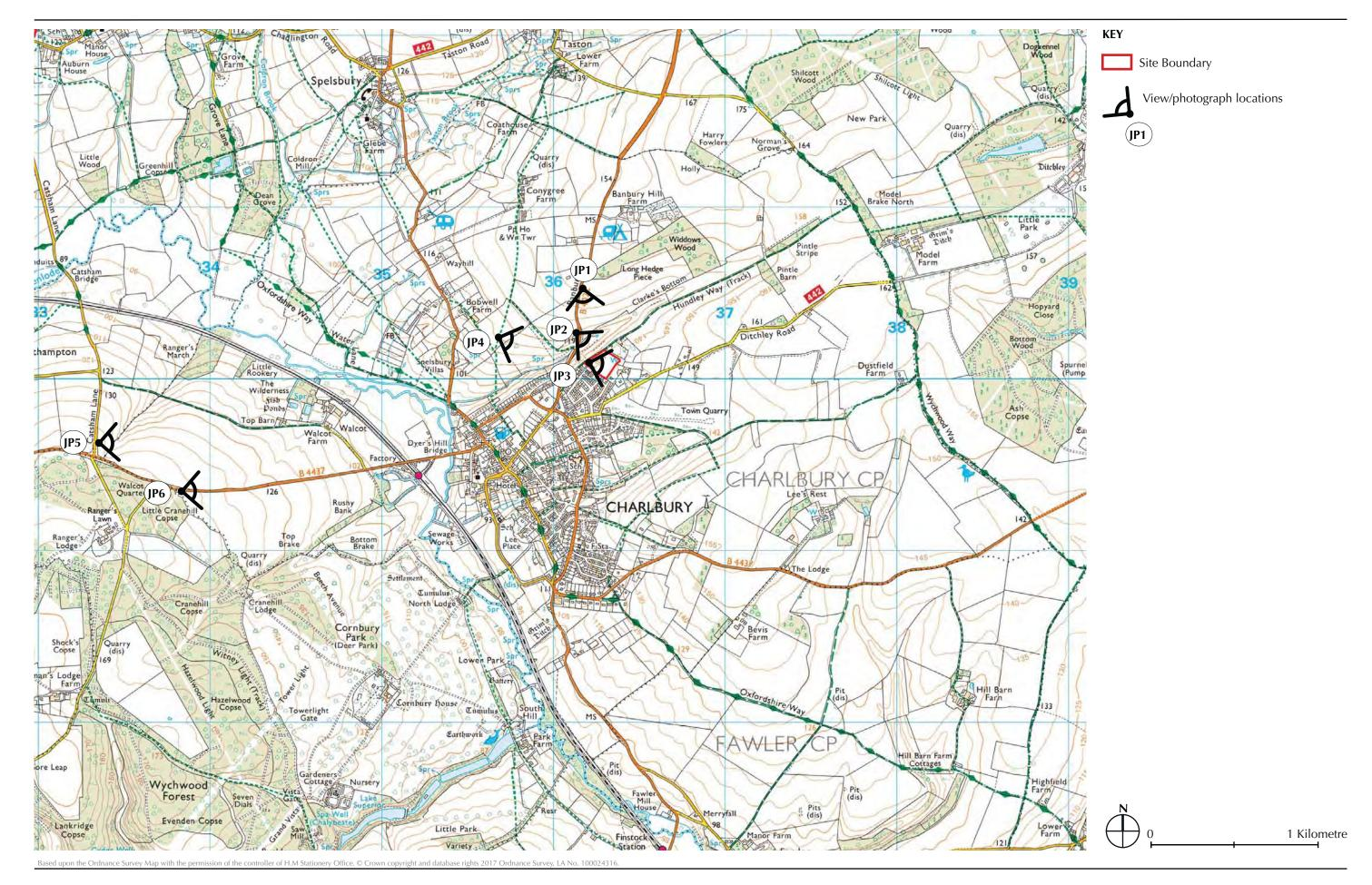
## **FIGURES**



LANDSCAPE & HERITAGE ADVICE - WEST OXFORDSHIRE LOCAL PLAN
WEST OXFORDSHIRE DISTRICT COUNCIL

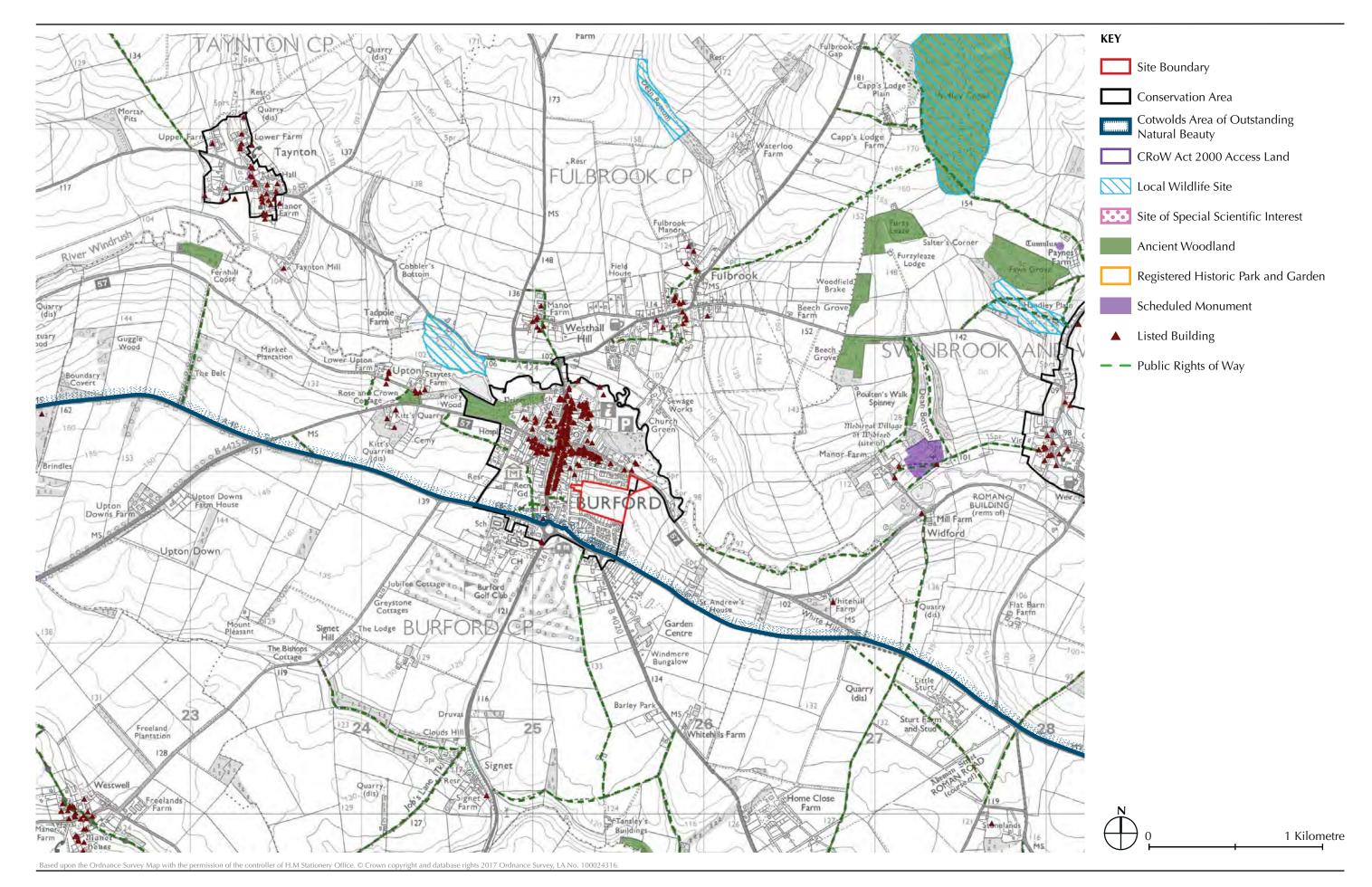
FIGURE 3.1
LAND NORTH OF JEFFERSON'S PIECE, CHARLBURY:
DESIGNATIONS



LANDSCAPE & HERITAGE ADVICE - WEST OXFORDSHIRE LOCAL PLAN
WEST OXFORDSHIRE DISTRICT COUNCIL

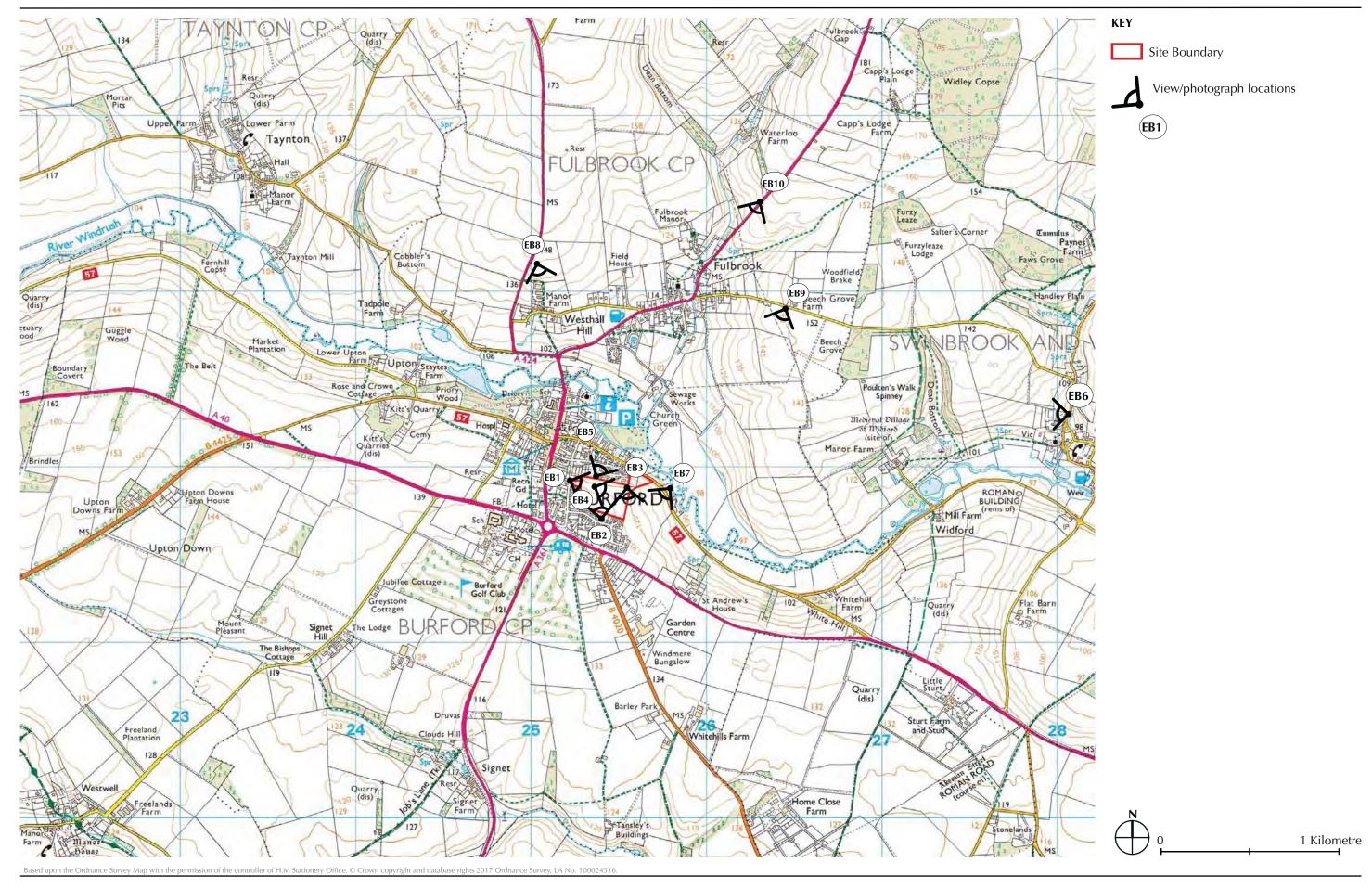
FIGURE 3.2
LAND NORTH OF JEFFERSON'S PIECE, CHARLBURY:
VIEWS



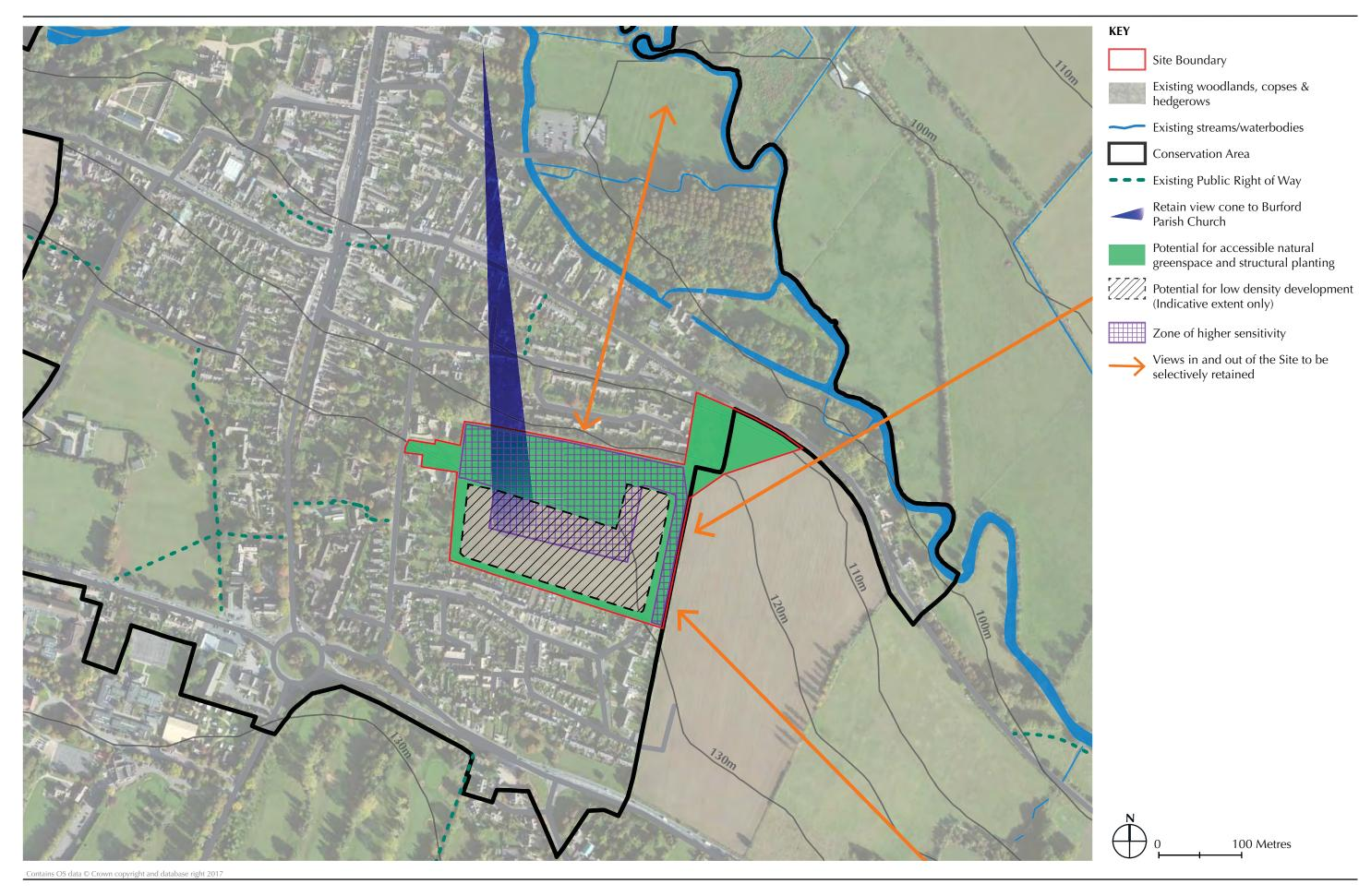


LANDSCAPE & HERITAGE ADVICE - WEST OXFORDSHIRE LOCAL PLAN
WEST OXFORDSHIRE DISTRICT COUNCIL

FIGURE 4.1 LAND EAST OF BURFORD: DESIGNATIONS

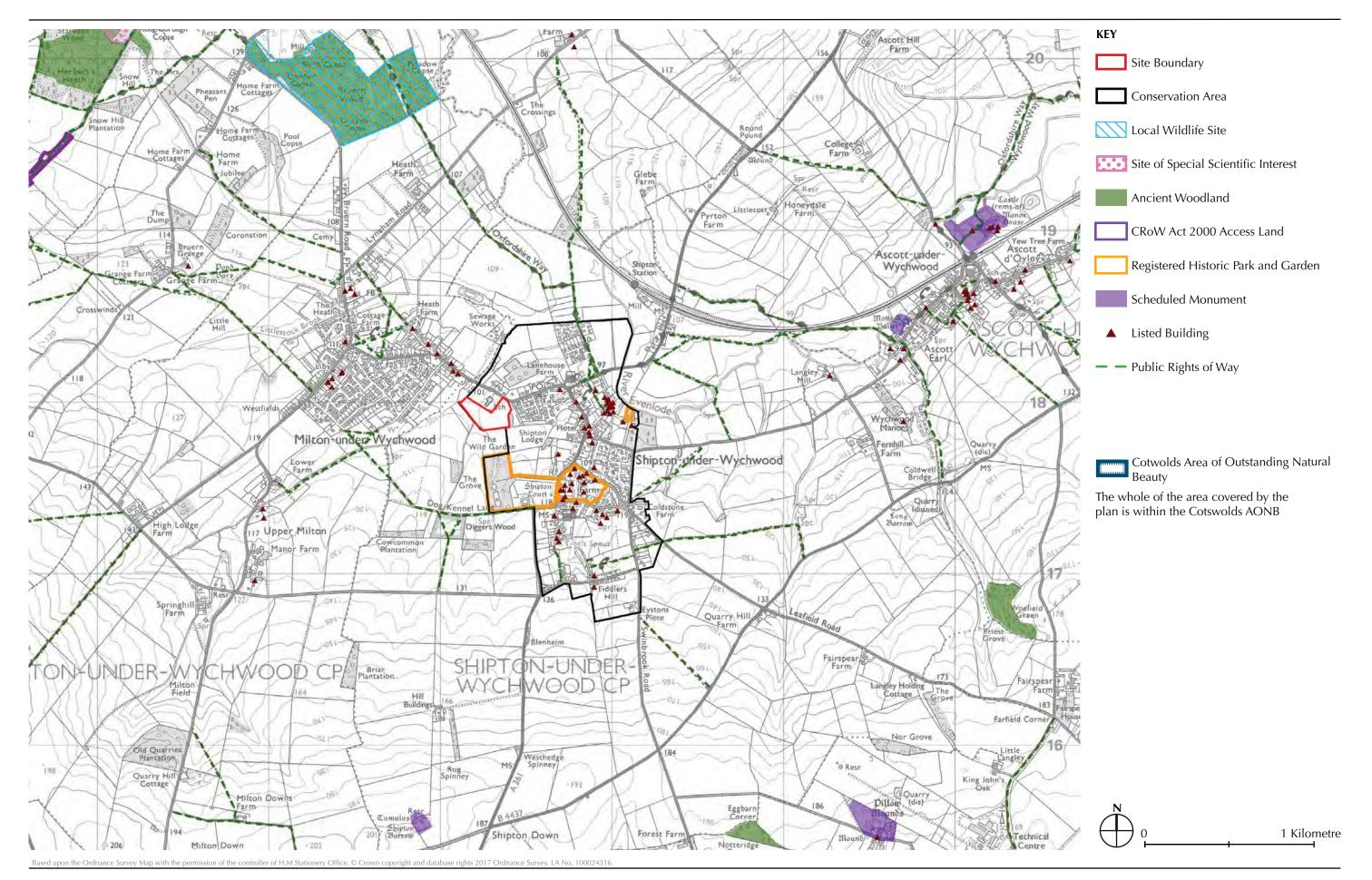






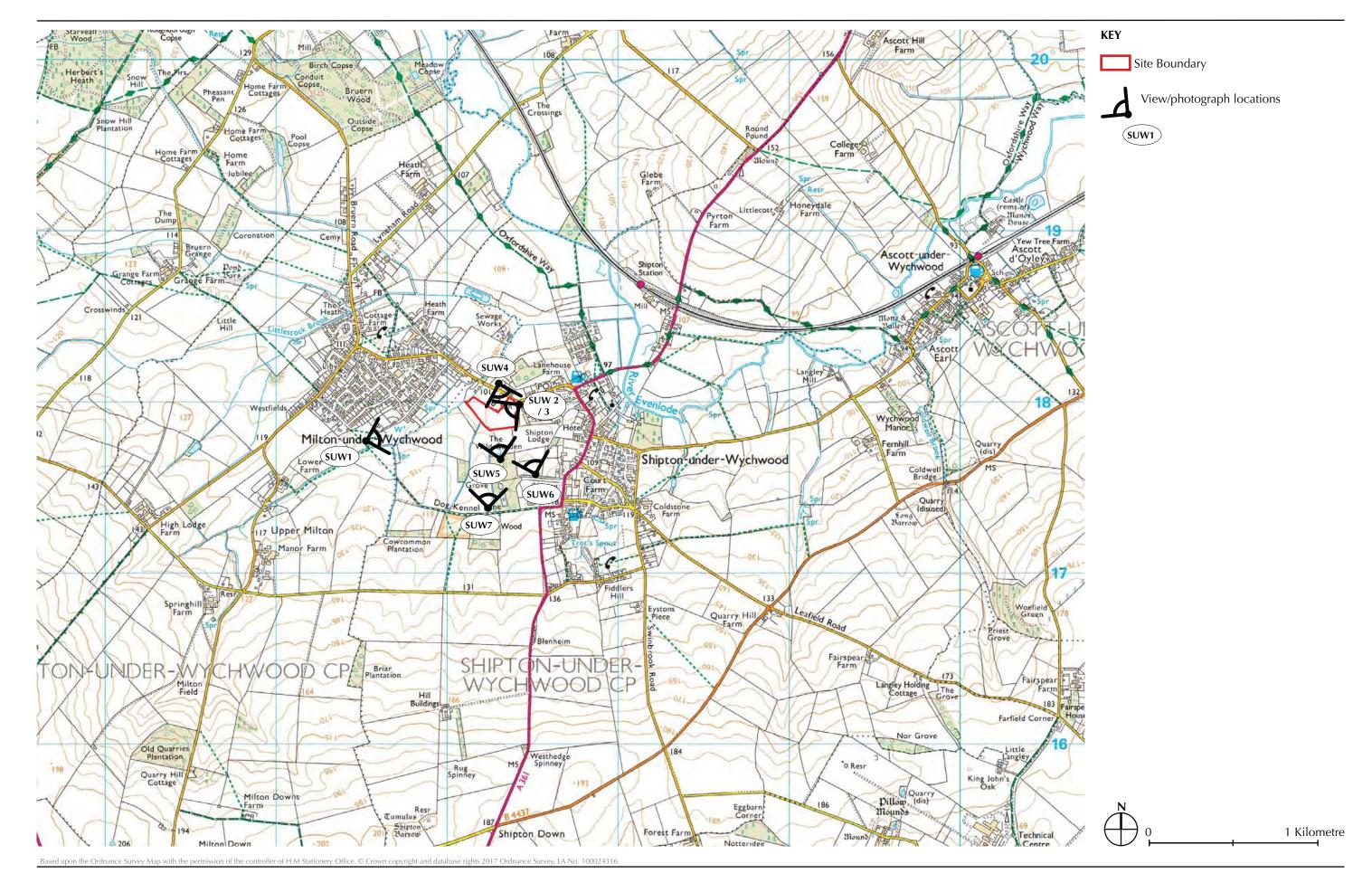
LANDSCAPE & HERITAGE ADVICE - WEST OXFORDSHIRE LOCAL PLAN
WEST OXFORDSHIRE DISTRICT COUNCIL

FIGURE 4.3
LAND EAST OF BURFORD:
OPPORTUNITIES & CONSTRAINTS



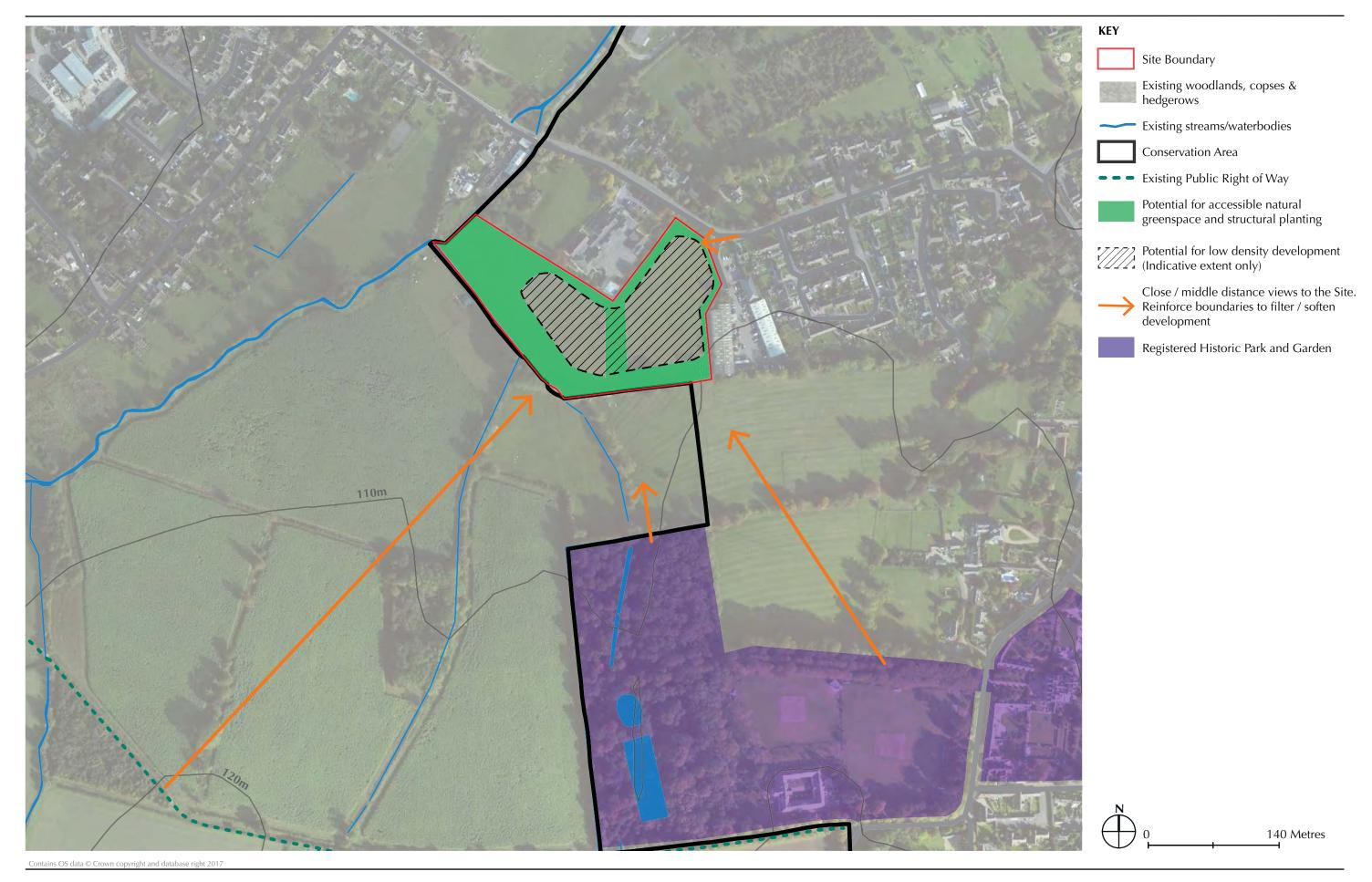
LANDSCAPE & HERITAGE ADVICE - WEST OXFORDSHIRE LOCAL PLAN
WEST OXFORDSHIRE DISTRICT COUNCIL

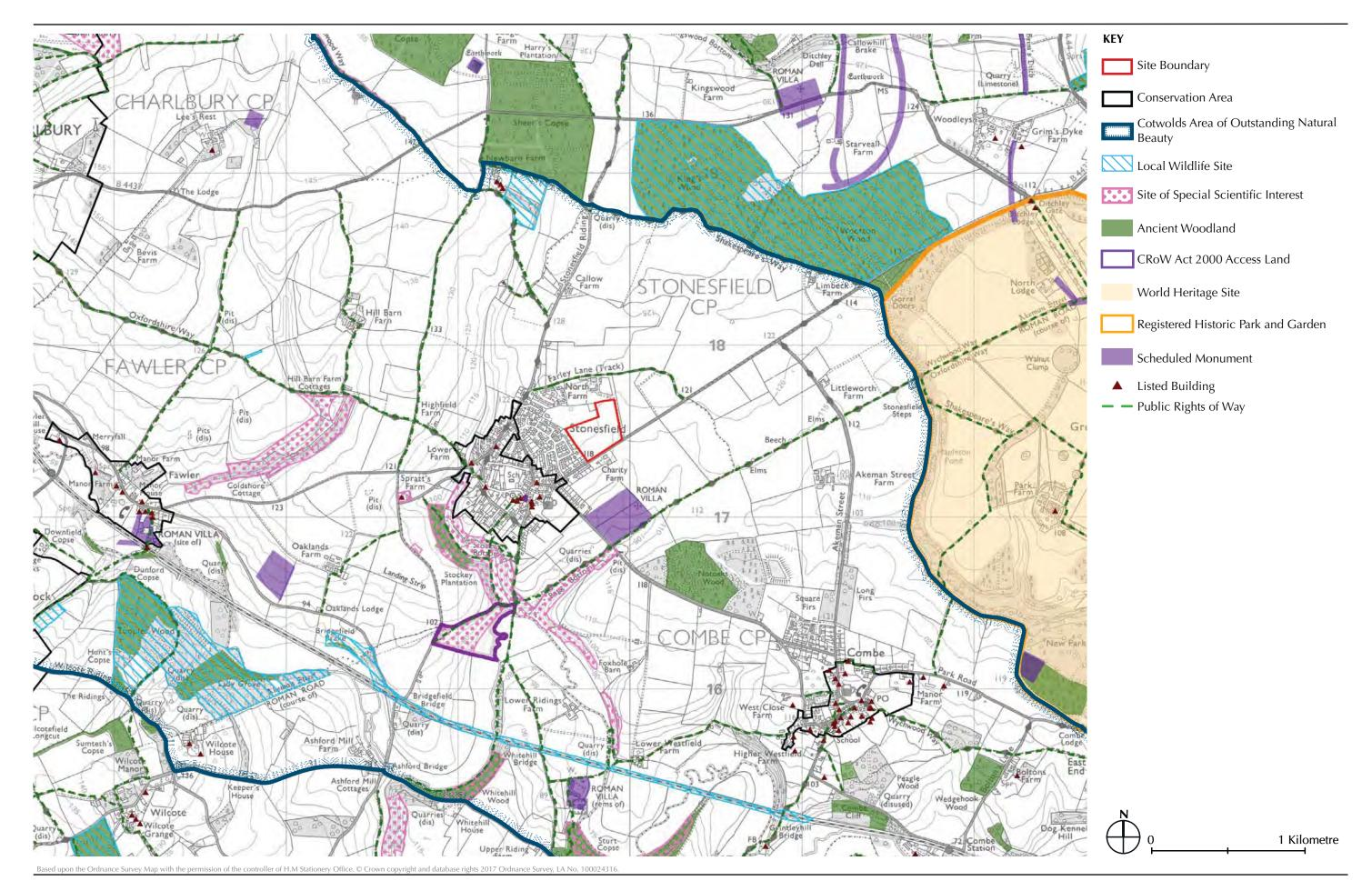
FIGURE 5.1
LAND SOUTH OF MILTON ROAD, SHIPTON-UNDER-WYCHWOOD:
DESIGNATIONS



LANDSCAPE & HERITAGE ADVICE - WEST OXFORDSHIRE LOCAL PLAN
WEST OXFORDSHIRE DISTRICT COUNCIL

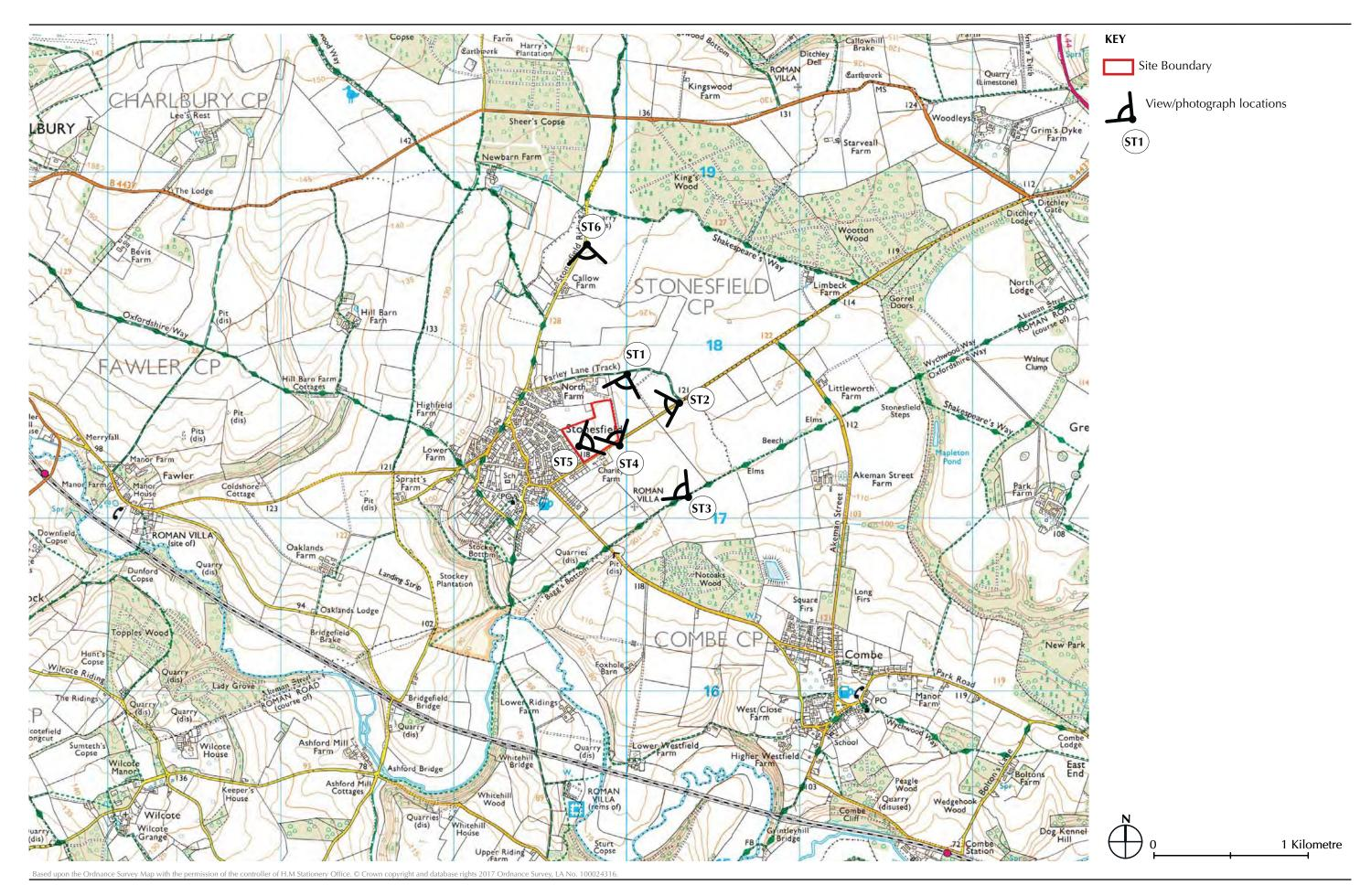
FIGURE 5.2
LAND SOUTH OF MILTON ROAD, SHIPTON-UNDER-WYCHWOOD:
VIEWS





LANDSCAPE & HERITAGE ADVICE - WEST OXFORDSHIRE LOCAL PLAN
WEST OXFORDSHIRE DISTRICT COUNCIL

FIGURE 6.1
LAND NORTH OF WOODSTOCK ROAD, STONESFIELD:
DESIGNATIONS



LANDSCAPE & HERITAGE ADVICE - WEST OXFORDSHIRE LOCAL PLAN
WEST OXFORDSHIRE DISTRICT COUNCIL

FIGURE 6.2
LAND NORTH OF WOODSTOCK ROAD, STONESFIELD:
VIEWS